## Halton Hills

## Active Transportation Master Plan

Acton & Georgetown School Presentation





## Overview

- 1. What is Planning?
- 2. What is Transportation Planning?
- 3. Role of Different Jurisdictions
- 4. Roadway Classification
- Street Design...what happened?
- 6. Transportation Modes
- 7. What is Active Transportation?
- 8. Complete Streets
- 9. Complete Streets Activity
- 10. Town of Halton Hills ATMP

#### **Provincial Statutes**

A legislated document which must be enacted without interpretation (i.e. **Planning Act**)

#### **Provincial Policies**

A statutory document outlining actionable policies to achieve the statute and interpreted based on the condition and context (i.e. **Provincial Policy Statement**)

#### Official Plan

A statutory document required by the Planning Act and Provincial Policy Statement (i.e. Town of Halton Hills Official Plan)

#### **Functional Master Plan**

A comprehensive, long-term plan of action for key municipal issues (i.e. Town of Halton Hills Transportation Master Plan)

#### Secondary Plan

Establishes local development policies unique to the area and adapts and implements the objectives, policies, and land use designations of the Official Plan to a specific area (i.e. Vision Georgetown Secondary Plan)

#### Land Use Controls

Guides how the Official Plan policies are implemented, monitored, and enforced (i.e. **Zoning By-law**)

Creates a vision to accommodate people of all ages and abilities

Addresses how communities are built for human mobility

## Transportation Planning

Considers future trends and technologies to address change

Sets out goals and strategies for planning design, and implementation





Set safety standards for new and imported vehicles and equipment



## **Provincial**

Ensures compliance with provincial policies, provides strategic guidance on emerging issues and develops design guidelines and standards



## Regional

Develops and implements plans and policies for roadways and lands that are owned and operated by the Region





Develops and implements plans and policies for roadways and lands that are owned and operated by the Town of Halton Hills

**Provincial Highway** 

Serve trips through the Region and the Town to surrounding areas

Regional Roads Serve local trips within Halton Region

Municipal Roads

Arteria Serve local trips within Halton Hills

Collector Serve as a connecting link between Regional/Arterial Roads

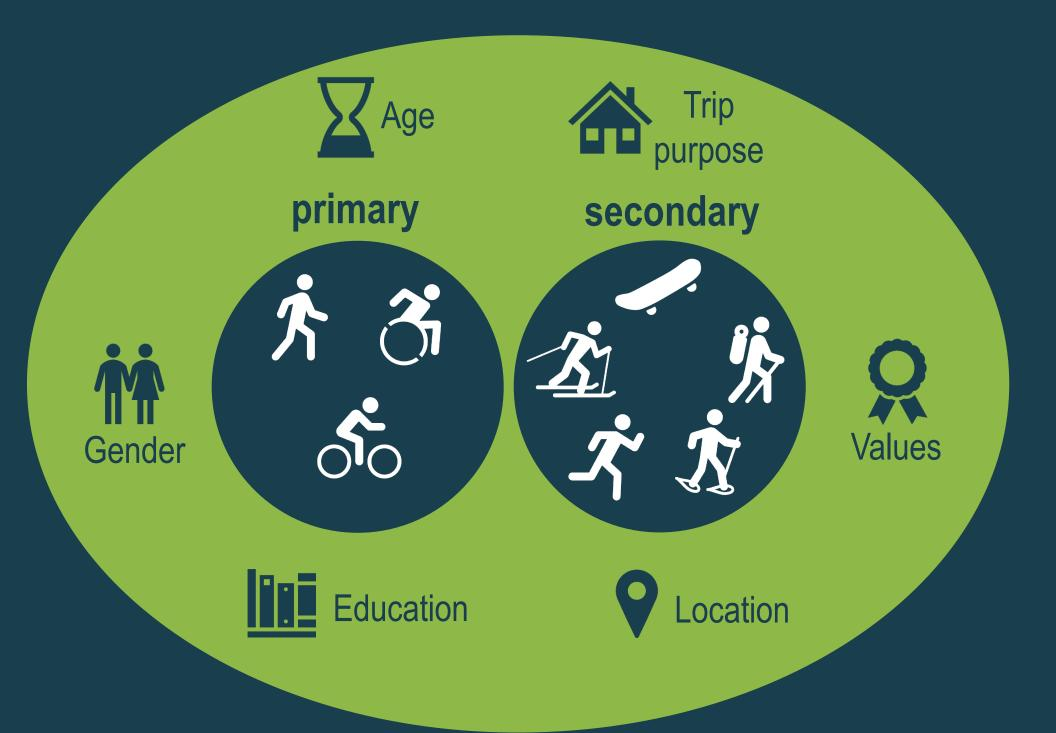
Local Serve residential streets



## Street design...what happened?!



# traditional the shift



## **Active Transportation is for everyone!**







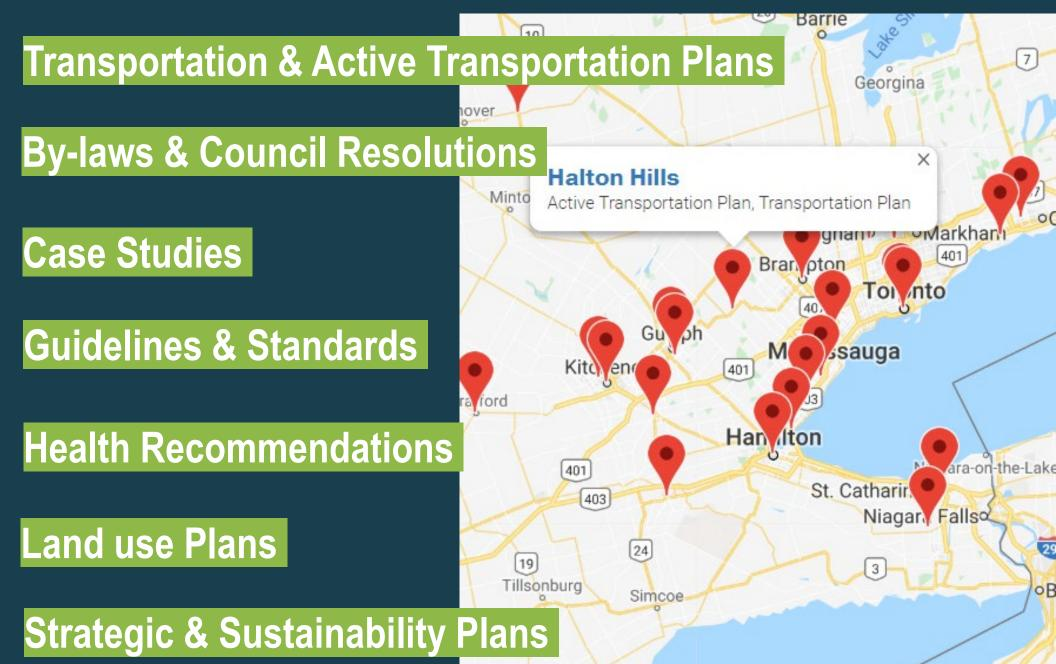
Convenient and safe public Providing Street Mixed land use creates transit and active transportation attractive and connectivity walkable communities Exterior facilities increase physical safe streets can encourages lighting can Complete communities have activity, and decrease the mitigate stressful active increase access to jobs, education, healthy amount of cars on the road. commutes transportation perception of food choices, and essential and increases services within a neighbourhood safety physical activity. MYKEN  $\mathbf{H}$ Attractive and accessible public spaces and parks provide opportunities for social Increased green spaces Complete Streets are designed to be safe interaction and outdoor physical activity. for all modes of transportation, ages and and vegetation help with air abilities. They support people to increase pollution and provide shade Access to green spaces and natural physical activity and safely choose active for pedestrians. environments supports better mental

well-being.

transportation.


11





Official Plans









## Let's get to work!



Investigate the street (google)



Write down the conditions and considerations



Build your street and identify your solutions



Pick a street and present it to the class

## The streets...



## Trafalgar Road

Regional Road

Right-of-Way Width: 35m



### **Queen Street**

Multi-Purpose Arterial Road

Right-of-Way Width: 35m

## The streets...



## Maple Avenue

Minor Arterial Road Right-of-Way Width: 30m



## Churchill Road N.

Collector Road

Right-of-Way Width: 26m

## The streets...

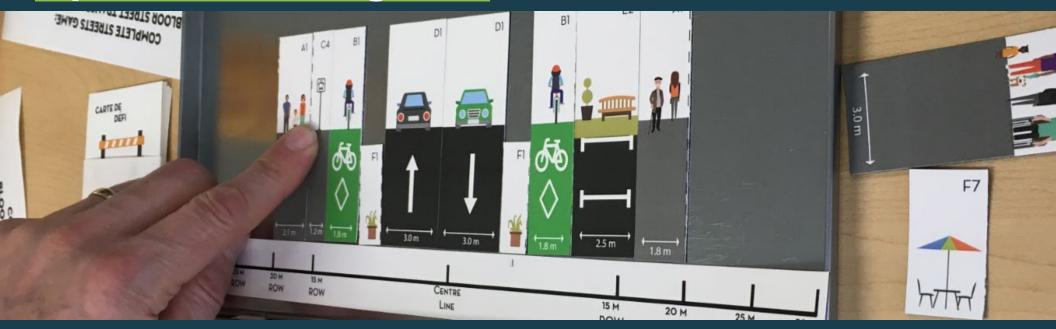


# Somerville Road Local Road Right-of-Way Width: 20m

## Option #1 – street mix (online)



## Option #2 – the game



## Town of Halton Hills Active Transportation Master Plan (ATMP)

- Functional master plan in the policy structure
- Builds upon the region's active transportation master plan
- Provide additional detail beyond the Official Plan and the Transportation Master Plan
- Provides high-level design recommendations for road and trail improvements
- Identifies opportunities for education and encouragement to create behavior change
- Provides policy recommendations to align existing and future policies
- Provides a high-level implementation strategy for day to day coordination

## Thank you. Questions?



