Intensification Opportunities Study Update



Public Open House # 2 November 14, 2019, 6:30- 8:30 p.m. Georgetown Cultural Centre, Helson Galery 9 Church St, Georgetown ON L7G 2A3





Welcome to Public Open House #2 for the Intensification Opportunities Study Update

 Review the display materials at the five information stations and discuss your questions and ideas with us

 Stop by our Public Consultation Information Station and see what others in the community have to say about intensification and let us know your thoughts

Please Sign In

Meet with Study Team Memebers

Thank you for attending!



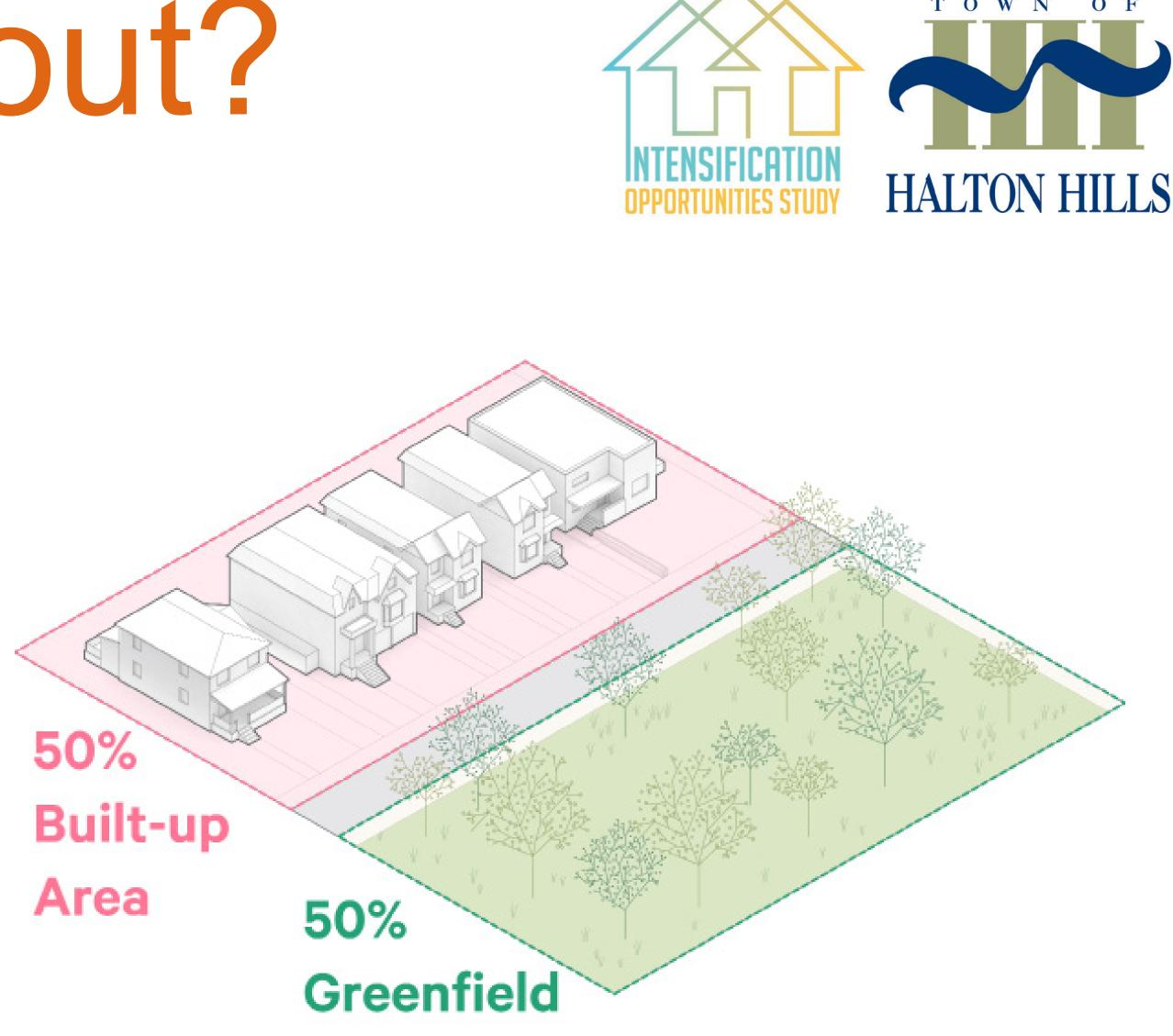


rmation s with us ation and y about ghts

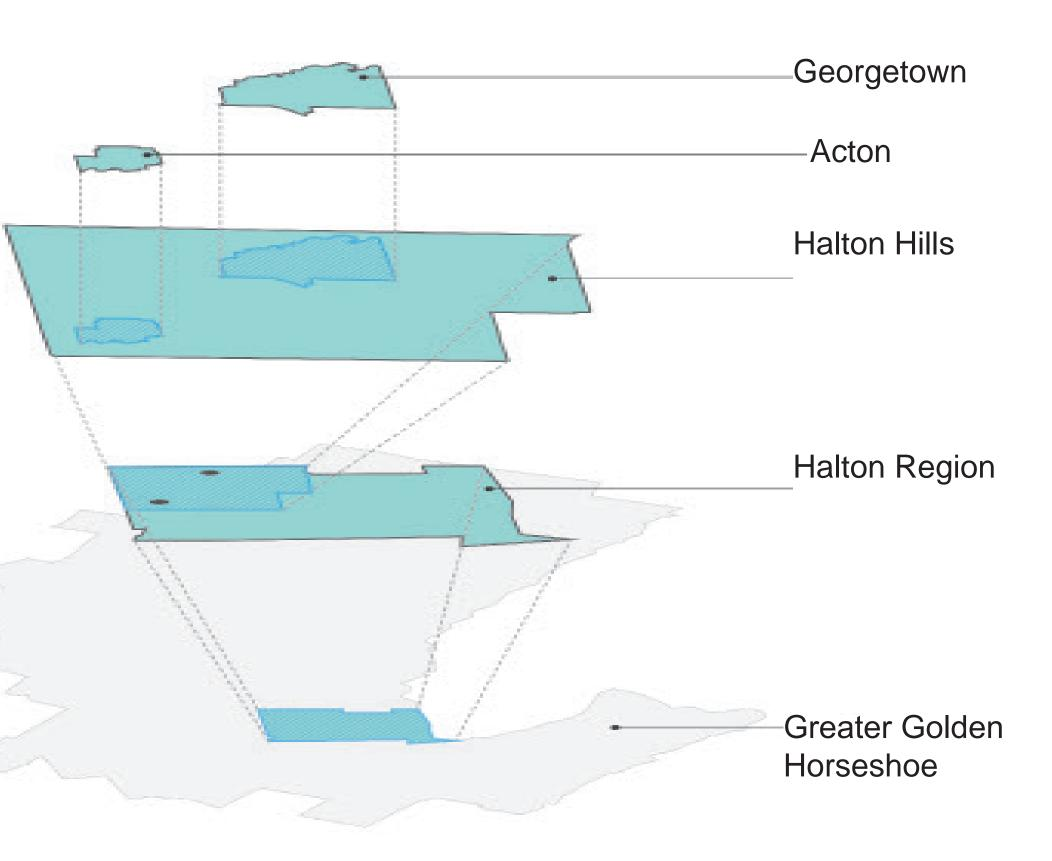
What is This Study all About?

Population growth is expected to continue in the Greater Toronto Area. The Provincial Growth Plan forecasts that the Region of Halton will grow by approximately 500,000 additional residents by 2041. The Region and all four municipalities (Burlington, Halton Hills, Oakville, Milton) must plan how best to accommodate growth in the community.

The Study looks at the best ways to accommodate new housing within the existing Urban Areas of Acton and Georgetown to the year 2041. The Town is completing this Study to understand how much growth can be accommodated in the areas suitable for intensification and provide input to the Region's growth allocation process as part of the Regional Official Plan Review.



50 percent of growth allocated to Halton Hills will need to be planned for in the Urban Areas of Georgetown and Acton.

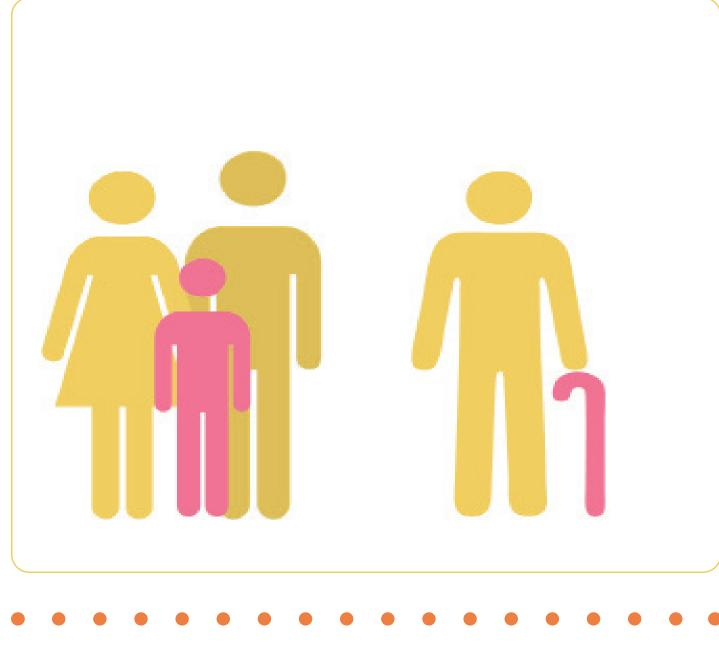


Why Plan for Intensification?



Using Land Efficiently

More people and jobs in the urban area reduces the need to expand the amount of developed land. This reduces pressure on developing farmland and natural areas.




Intensification provides for many different types of homes, allowing people to stay in the community as their housing needs change over time.

We want to Plan for Intensification with you!

Your feedback will help us refine the Study's findings. We encourage you to learn more about the Study and ask questions. Please leave us your comments using post-it notes in the Public **Consultation Information Station ahead.**

Providing Housing Options



Promoting Community Health and Sustainability

A greater mix of uses encourages walking and reduces the need to drive. This provides both public health and environmental benefits.





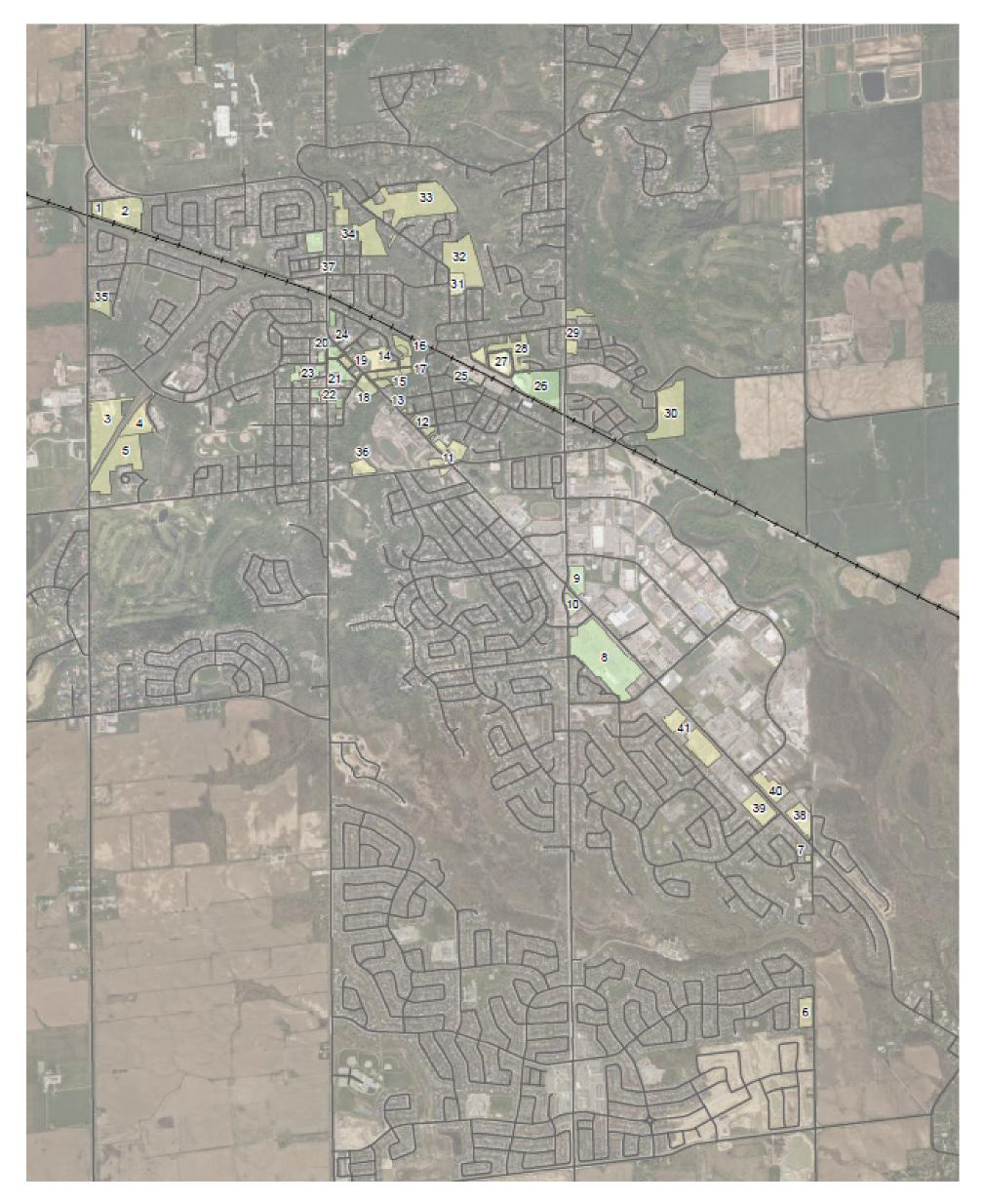
Using Tax Dollars Efficiently

More people and jobs in the same area optimizes the use of existing infrastructure and potentially reduces the need to build new, costly infrastructure.

Transportation Assessment

A Transportation Assessment was completed to evaluate existing conditions surrounding the identified major intensification blocks and areas where improvements are suggested.

Average Score Georgetown



Average Score Acton



Each Intensification Property Block was assessed based on four transportation criteria: Capacity, Access, Transit, and Active Transportation

* Numerical values were assigned to each of the assessment performance measures (Good, Fair, or Poor) in order to allow for an overall score to be calculated. The Overall score for each Intensification Property block was calculated based on the average assessment results of the four transportation criteria.



Good

Fair

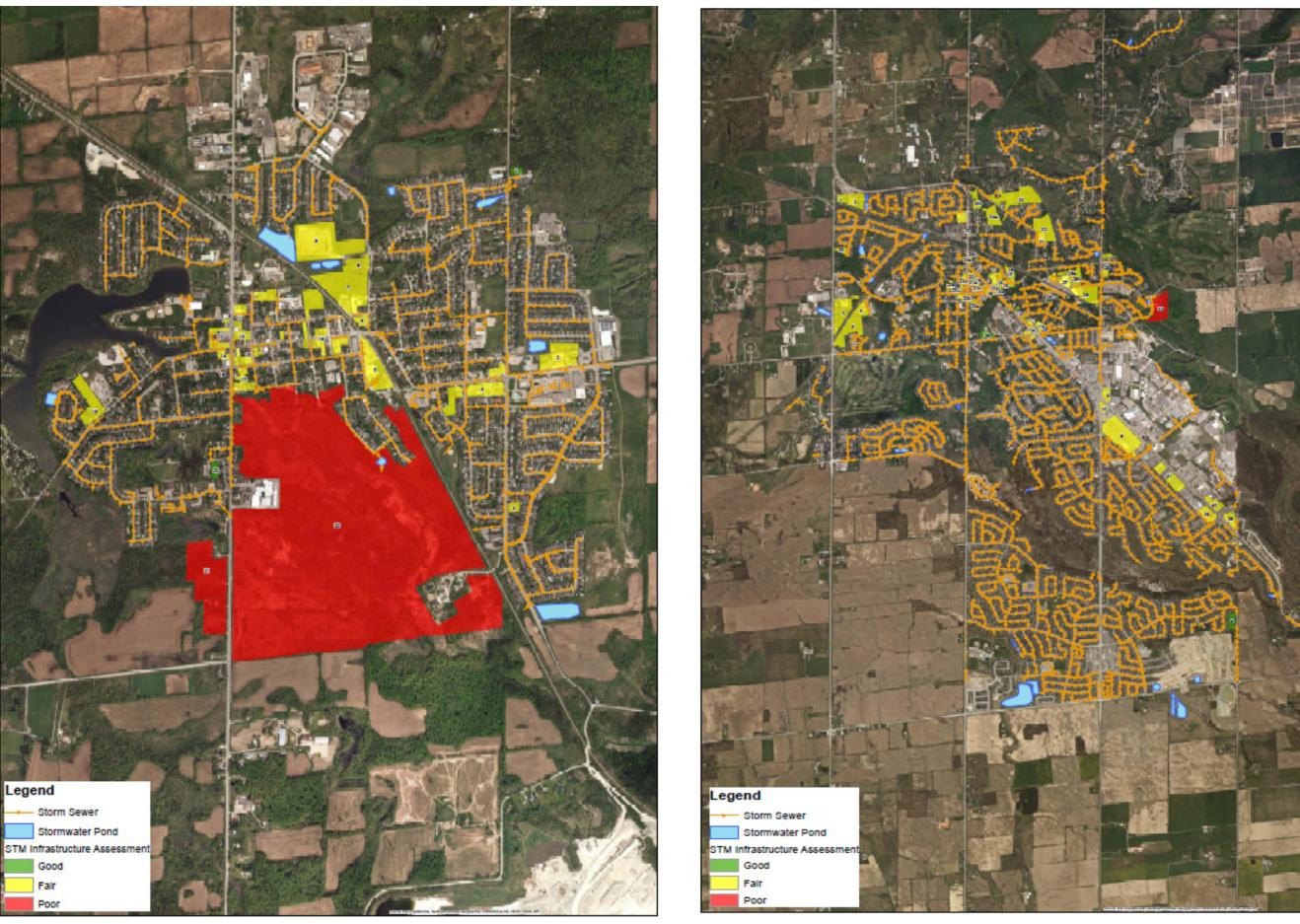
Poor/needs improvement

Servicing Assessment

A Servicing Assessment was completed to identify current conditions and areas where improvements are recommended.

Acton Storm Services

Georgetown Storm Services

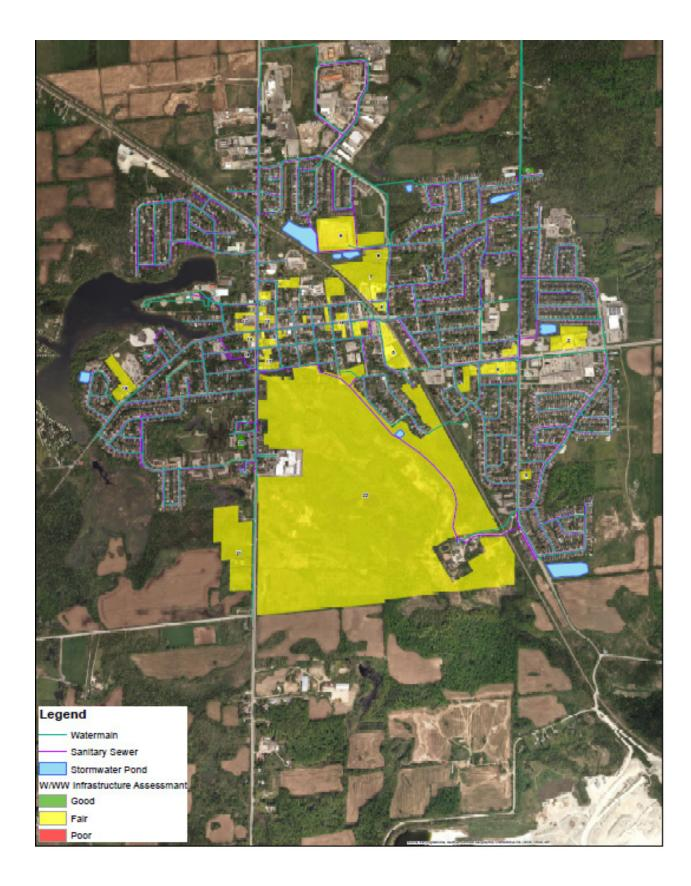


* A poor overall score represents Lack of servicing infrastructure at the moment.

Criteria	Definition		Assessment
Tim <mark>eline</mark>	Timing of proposed intensification	Good: Fair: Poor:	Proposed development occurring between 2032 – 2041 Proposed development occurring between 2022 – 2031 Proposed development occurring between 2016 – 2021
Availability of Infrastructure	The proximity and ease of access to the servicing infrastructure (storm, water and sanitary sewers/mains)	Good: Fair: Poor:	Servicing infrastructure is available and capacity is known. Servicing infrastructure is available, however, capacity is unkr Servicing infrastructure is unavailable.
	Development of properties at	Good:	Lower proposed intensification density is expected to have le impact on servicing infrastructure and/or lower potential requirement for additional servicing infrastructure
Intensification	high, low or medium density. Less intensification is expected to have less impact on infrastructure	Fair:	Medium proposed intensification density is expected to have impact on servicing infrastructure and/or a medium potential requirement for additional servicing infrastructure
		Poor:	High proposed intensification density is expected to higher in on servicing infrastructure and/or a higher potential requirem for additional servicing infrastructure

e some

Acton Water/Wastewater



A decision matrix based on a numerical scale of 0 - 3 was used to identify recommended areas for servicing infrastructure investments and/or further assessment. These are areas where the servicing infrastructure needs to be reviewed in detail, and potentially upgraded to support future development. The areas were determined in two ways:

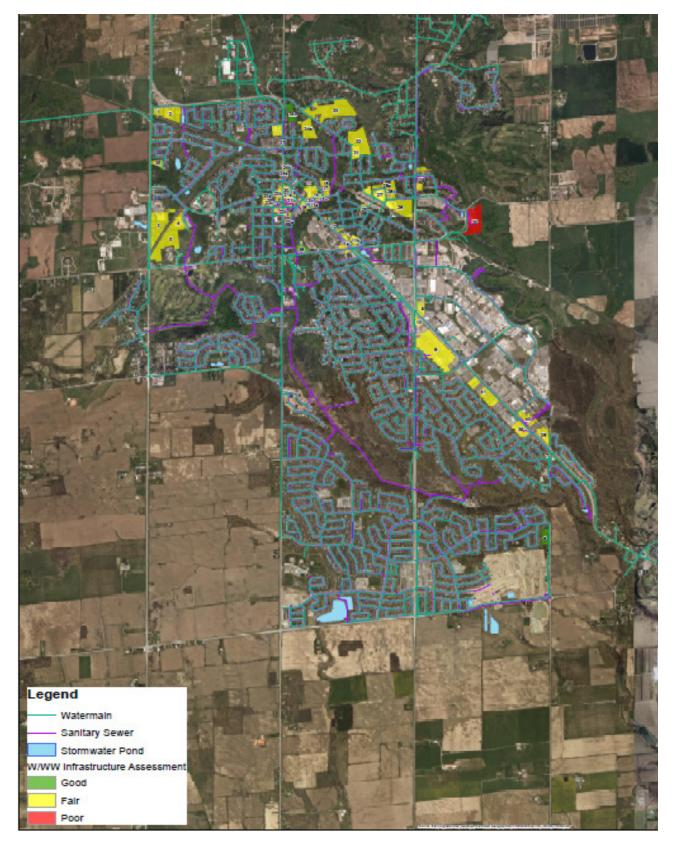
there is limited availability of infrastructure.

capacity





Georgetown Water/ Wastewater



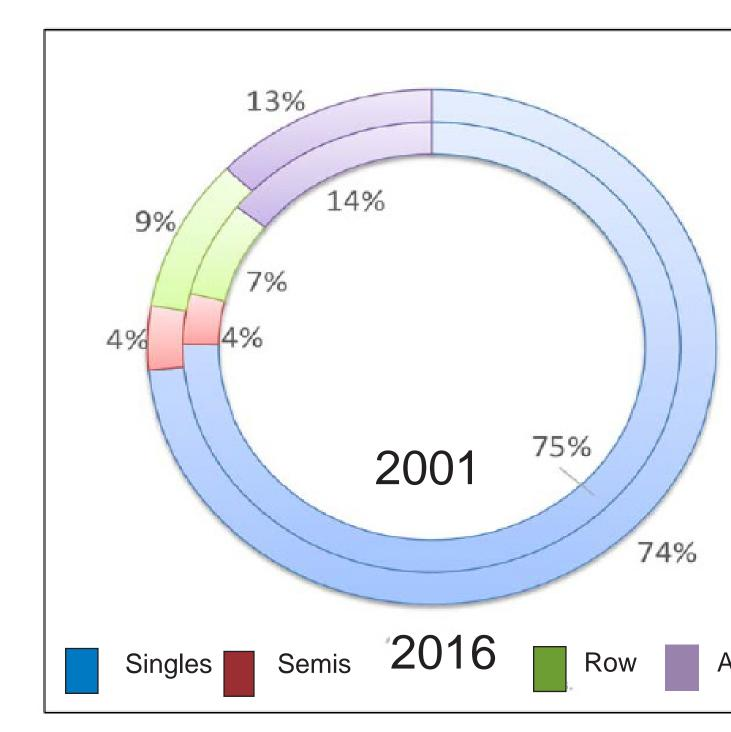
- New developments are being proposed within a short time frame and
- The intensification density of future infrastructure may not have sufficient

Market Assessment

Based on the number of sites suitable for intensification in the Urban Areas of Acton and Georgetown combined with market demand, approximatelly 5,800 units were identified to the year 2041 (the 2009 Intensification Opportunities Study identified 5,100 units).

Market Demand

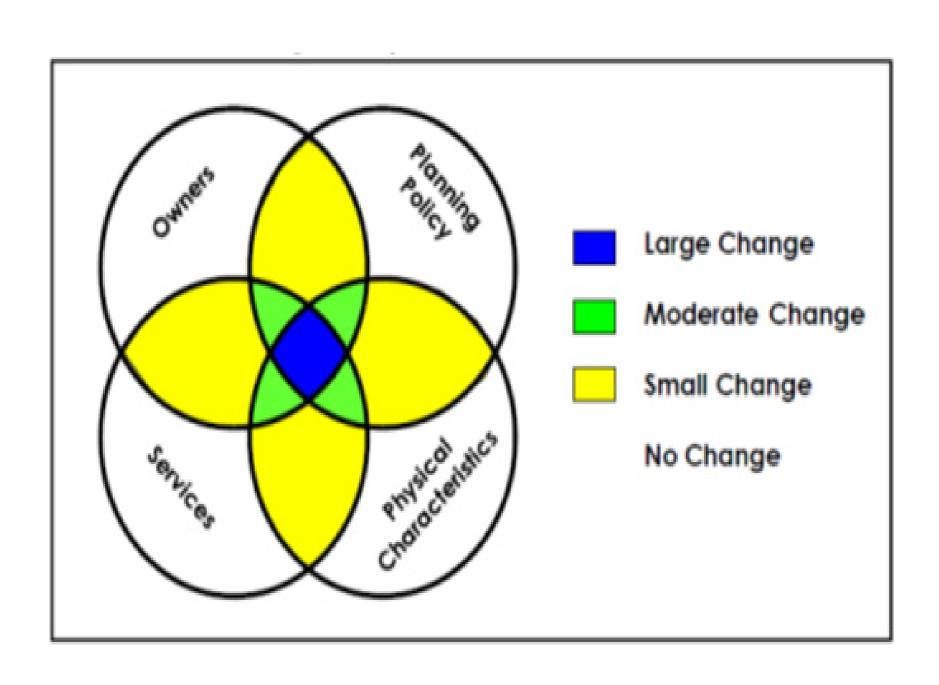
Meeting the 50% intensification target will require more intense development (i.e., low rise apartments, stacked townhomes, rowhomes), representing a shift in the pattern of housing and housing demand in the Town.



Households by Housing Type, Halton Hills, 2001 & 2016

It is important to plan for an available supply beyond the proposed target for intensification units in order to account for those sites which may not come to market.

Factors Influencing Redevelopment Likelihood



Those sites that are more likely to redevelop are:

- » large
- » vacant
- » have good site configuration
- » do not require assembly with other parcels

- contamination from prior uses




» are designated and zoned for residential uses » not deterred by significant planning fees and charges » not constrained by environmental features or

Design Guidelines

New Infill Design Guidelines have been prepared to ensure that new development within Mature Neighbourhoods, Contemporary Neighbourhoods and Nodes and Corridors fits within its existing and planned context.

As part of the Study, the Downtown Acton and Guelph Street Design Guidelines were updated to include current best practices related to:

Access and Circulation (e.g. Site Design (e.g. lot area, lot service access, parking). dimensions, and lot coverage)



Landscaping and Private Open Space Design (e.g. street trees, outdoor amenity space)

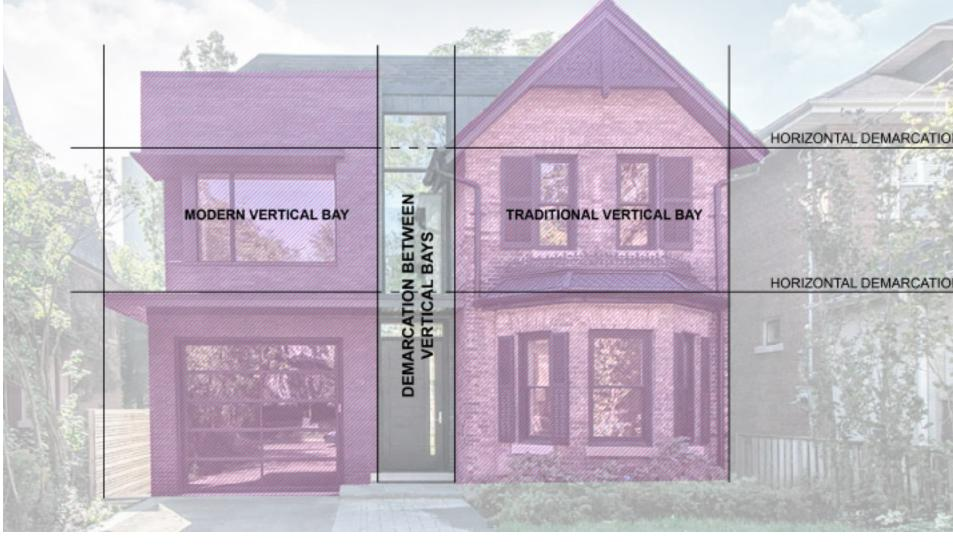





Building Design (e.g. height, articulation and detailing)














Display spaces and storefronts should relate directly to the adjacent street.

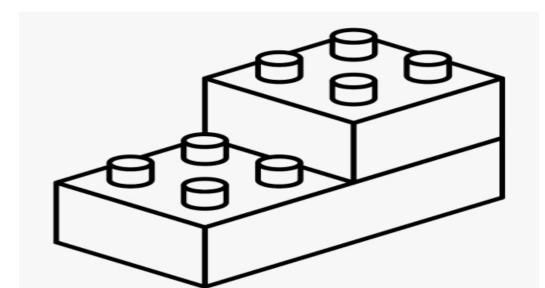
Buildings should have a unique identity, while respecting and responding to the existing context.

The use of permeable surface materials should be considered within pedestrian walkways.

How We Heard From You




Notice




LEGO Workshops

Through these activites we heard from over 400 people: 180 117 164 In Person online Website Hits



Online and In Person Survey



Social Media Posts







Two Public Open Houses

Pop-Up Consultation at Farmer's Markets and Fall Fairs

What We Heard

You told us about what you thought was important when planning for intensification. Place a sticker on the comments below you support:

"Protect Greenland, rural areas and the natural environment"

"Need to enhance transportation to address potential traffic and parking concerns"

"Create development that supports communities and families"

"Intensification Areas need to have access to services, amenities and jobs"

"Plan for a variety of housing including affordable/rental, senior's housing and accessible units"

"Infill development must be sensitive to the existing neighbourhood context i.e., type of housing, lots, landscape"

"Concern with how intensification could change the community"

"New development should help beautify the community"

"Transit should be a priority when planning for intensification"

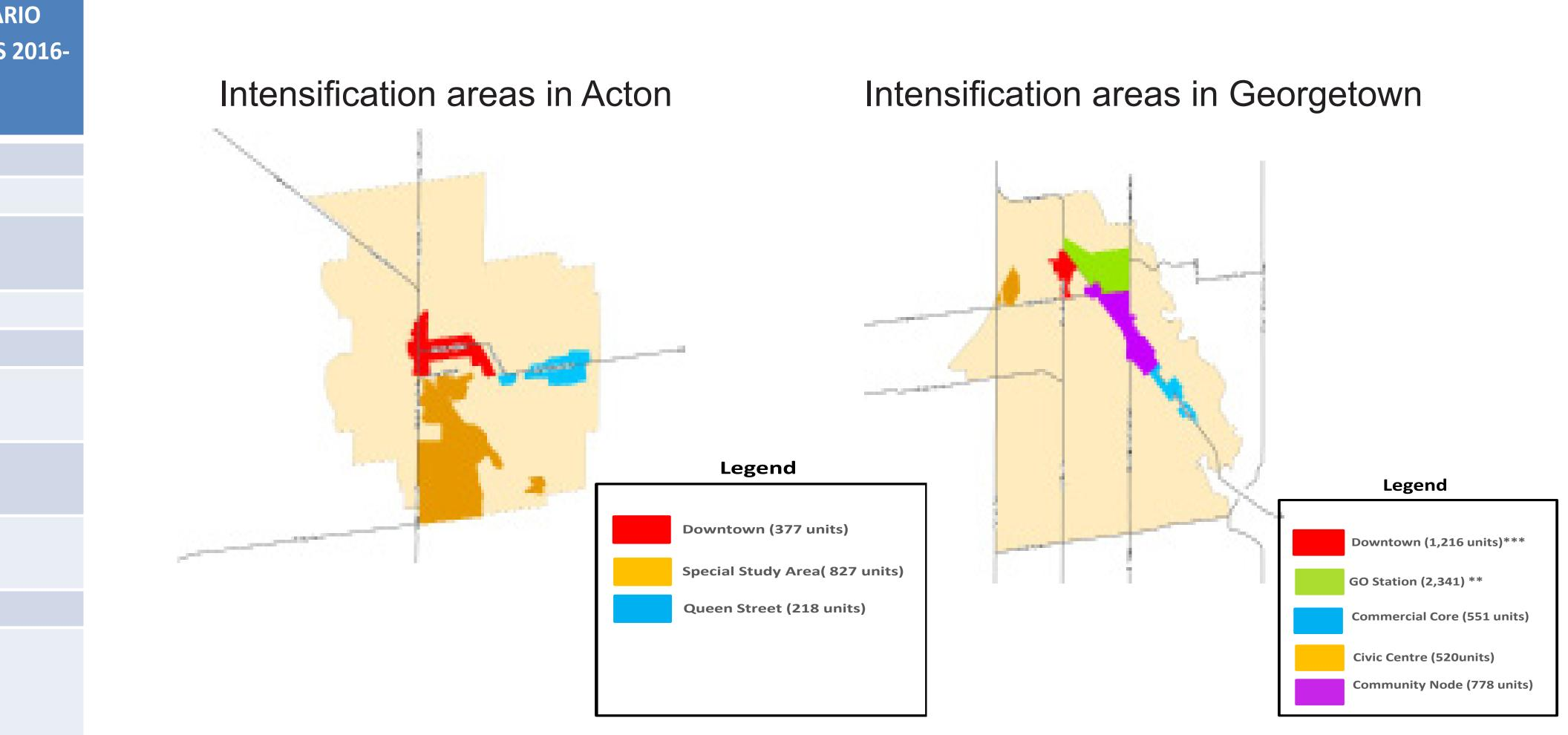


Number of Units to 2041

INTENSIFICATION AREA	CURRENT INTENSIFICATION TARGETS (TOTAL# OF UNITS TO 2031)	PREFERRED SCENA (TOTAL # OF UNITS 2041 TARGET)
Acton Special Study Area	1,240 units	827 units*
Acton – Downtown	90 units	377 units
Acton – Other Intensification	460 units	369 units
Acton – Queen Street Corridor	N/A	218 units
ACTON TOTAL	1,790 units	1,791 units
Georgetown – GO Station/Mill Street Corridor	1,540 units	2341 unit**
Georgetown – Community Node	170 units	778 units
Georgetown – Civic Centre District	520 units	520 units
Georgetown – Downtown	340 units	1216 units***
Georgetown – Other Intensification	630 units	785 units
Georgetown – Guelph Street East	N/A	551 units
GEORGETOWN TOTAL	3,200	6,191 units
Hamlets	110	N/A
TOTAL – ACTON & GEORGETOWN	5,100 UNITS	7,982 UNITS

*Further Analysis required in order to evaluate development potential of the Study Area.

Number refined based on additional study for GO Station Area. * As per the Destination Downtown Study.




The preferred Scenario consists of a parcel by parcel analysis inside the Built Boundaries of Acton and Georgetown and considers: Lot size/existing OP densities known background conditions

- Market Assessment
- Public consultation



Servicing and Transportation Assessment

Planning Toolbox to Support Infill



Prepare Major Transit Station Area boundaries for the Acton and Georgetown GO Station Areas as Part of the Employment Land Needs Study

What is an MTSA?

It is an area within an approximate 10 minute walk (500m radius) of a transit station. The Province has identified these areas as key areas for intensification, mixed use development and active transportation.



Why?

These are priority areas where we heard from the community that additional intensification makes sense. They are major roads within the community and have access to existing public transit (GO Bus Service).

Additional Intensification Areas have been identified including the Guelph Street East Corridor in Georgetown and the Queen Street Corridor in Acton.



Planning Toolbox to Support Infill Redefining the High Density designation in the Official Plan

For what?

To facilitate Intensification. The Official Plan currently identifies High Density as 100 units per net residential hectare and maximum building height of 8 storeys. The current density calculation (the ratio of residential use per given area of land) is difficult to implement on the ground, therefore, requiring Official Plan Amendments for proposals in key intensification areas.


How?

By defining High Density with a Floor Space Index (FSI) calculation and a maximum height restriction. FSI is used as a density measure: a higher FSI ratio = more dense developement. By controlling density through FSI and height, you will create greater flexibility in building design and configuration, while ensuring building heights that are appropriate for the area. This will help to more effectively integrate the redevelopment into the existing neighbourhood.

What is FSI?

Floor Space Index (FSI) is an alternative method to units per net residential hectare to express density. The FSI represents the percentage of the total area of the property to be occupied by the building. For instance, a one storey building occupying the entire property, from lot line to lot line, would have an FSI of 1.0 while a two storey development occupying 50 percent of the property would have an FSI of 2.0.

FSI = 1.5



6 floors = quarter lot coverage

- 3 floors = half lot coverage
- 1.5 floors = full lot coverage



What's Next?



Contact us! Email:mricci@haltonhills.ca Visit the webpage: https://www.haltonhills.ca/intensification

Fall 2019/ Winter 2020

Committee Meeting #4 Public Open House #2 Report to PPT Committee Draft Official Plan Amendment Statutory Public Meeting Report to PPT Committee



